Munro Sports Park

Community Presentation, May 02, 2022

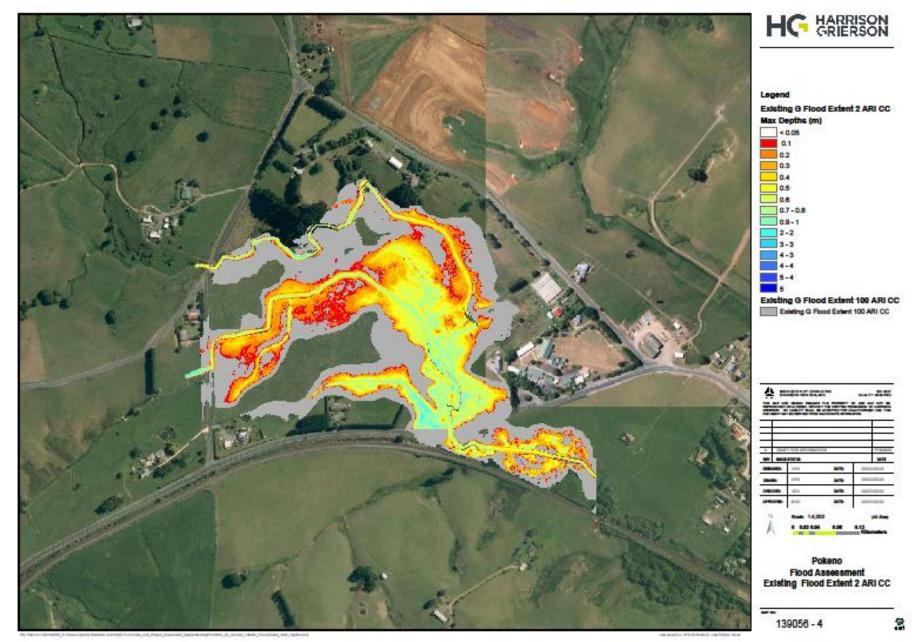


Fig.01 Pre works Flood Assessment. This was the site flooding status before any work to the new stream had begun

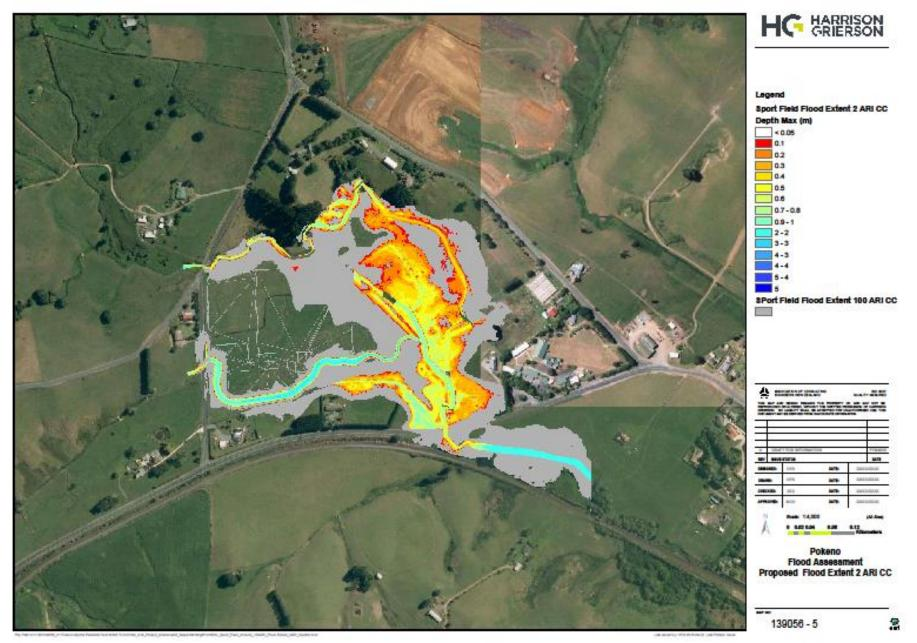


Fig.02 Post works Flood Assessment. This is the improved site flooding status with the new stream connection.

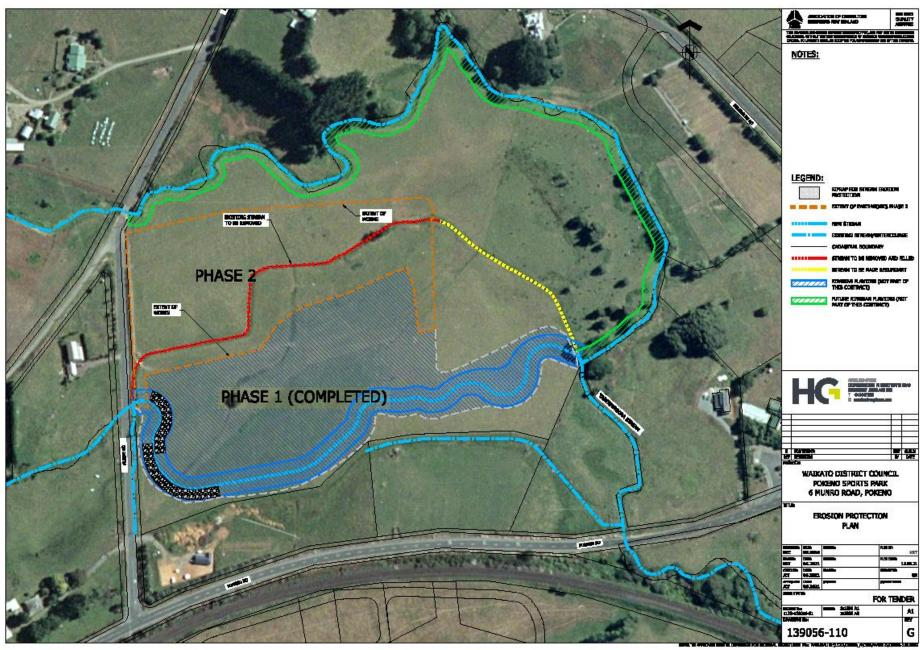
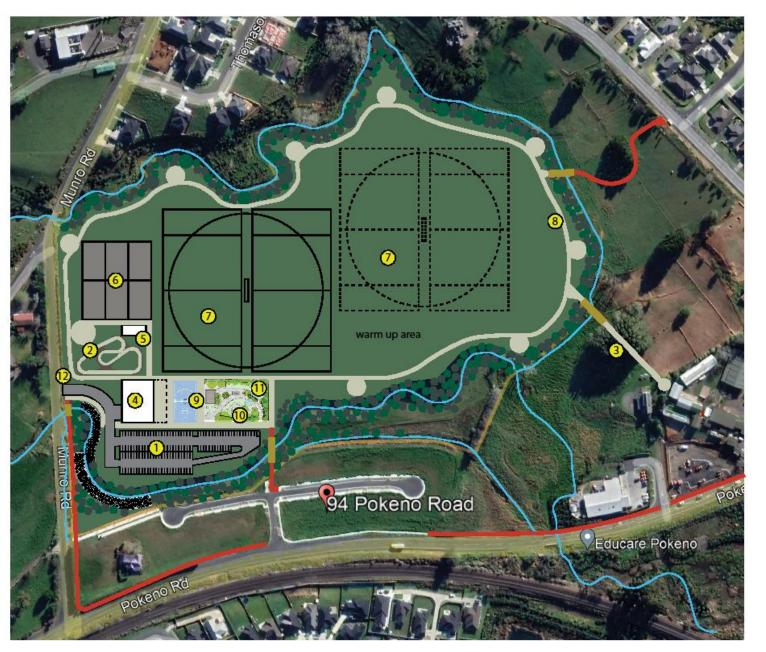


Fig.03 Ground Works plan showing new stream and ground improvement works complete, plus scope of upcoming ground improvement works.



C P R W

- Carparking (133) Capacity meets District Plan requirements.
- Bike pump track / skate park or other unstructured active recreation.
- Possible pedestrian connection to school. (Relies on MOE easment at boundary of 62 Pokeno Rd & 19 Helenslee Rd.)
- Multi Purpose Community Facility (600sq.m)
- Toilets / equipment store / park services.
- 6 Hard Courts (netball / basketball).
- Playing fields.
- Activity trail and fitness stations.
- Basketball half courts.
- Playground.
- Social space (BBQ / picnic / start of activity trail.
- Public transport stop.
- Pedestrian / accessible connections for further discussion.

Munro Park Masterplan Study April 2022 1:2000@A3 SK-220414-01